



Asda build brochure



Asda build brochure



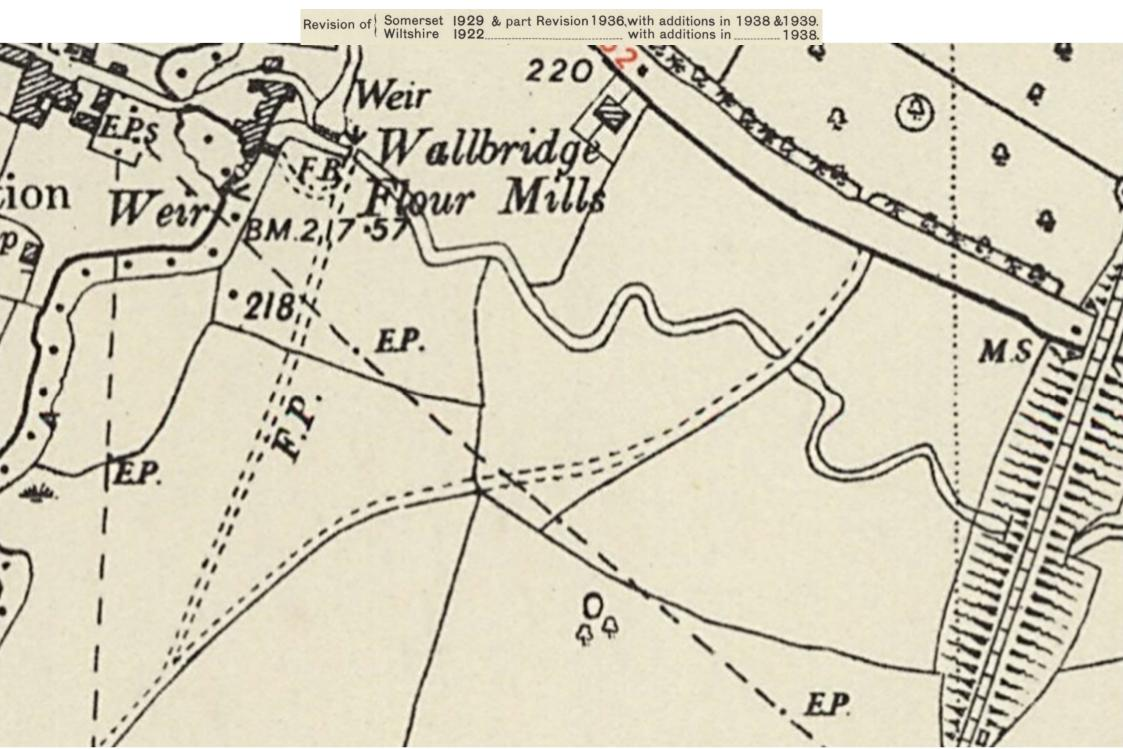
Compiled from 6" sheets last fully revised 1902-39. Other partial systematic revision 1938-55 has been incorporated.

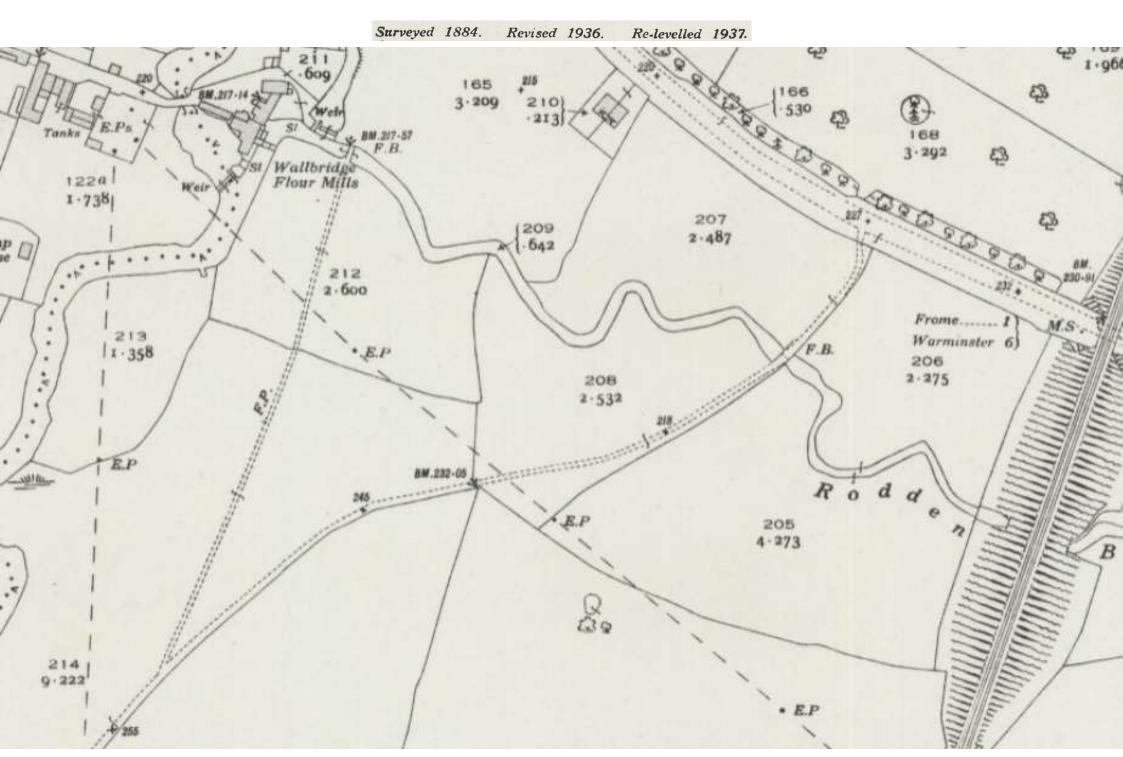


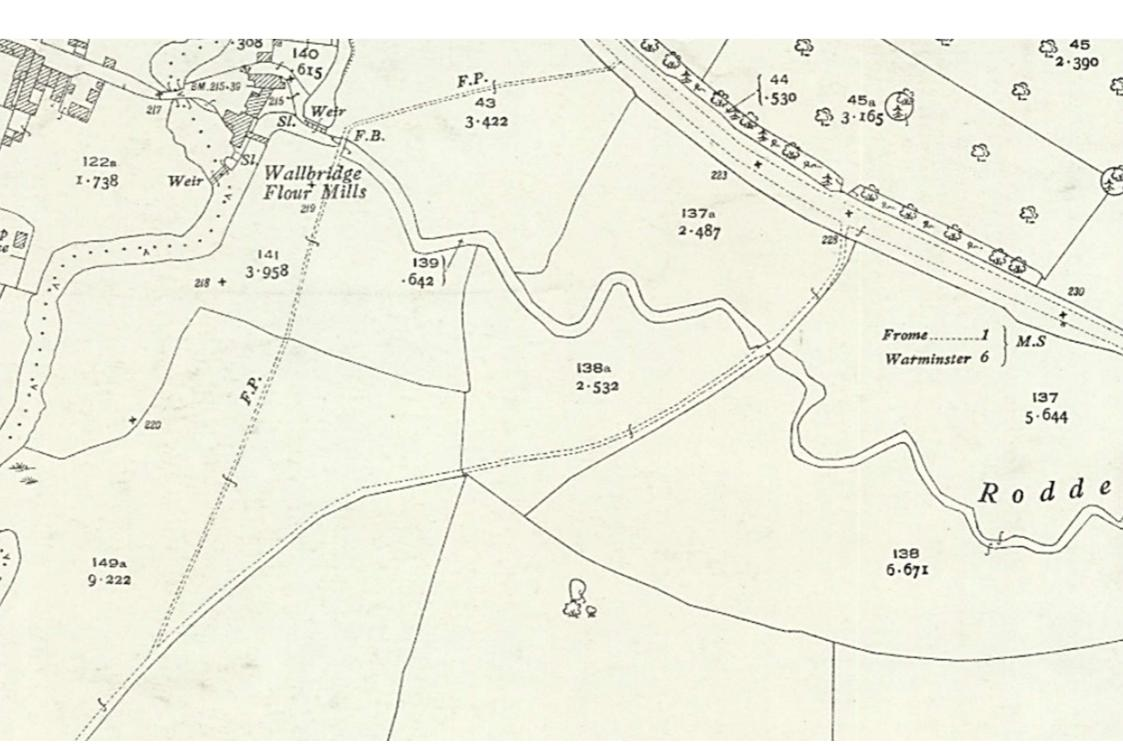


https://maps.nls.uk/view/101461330

OS Six-inch Revised 1939 Published ca.1950

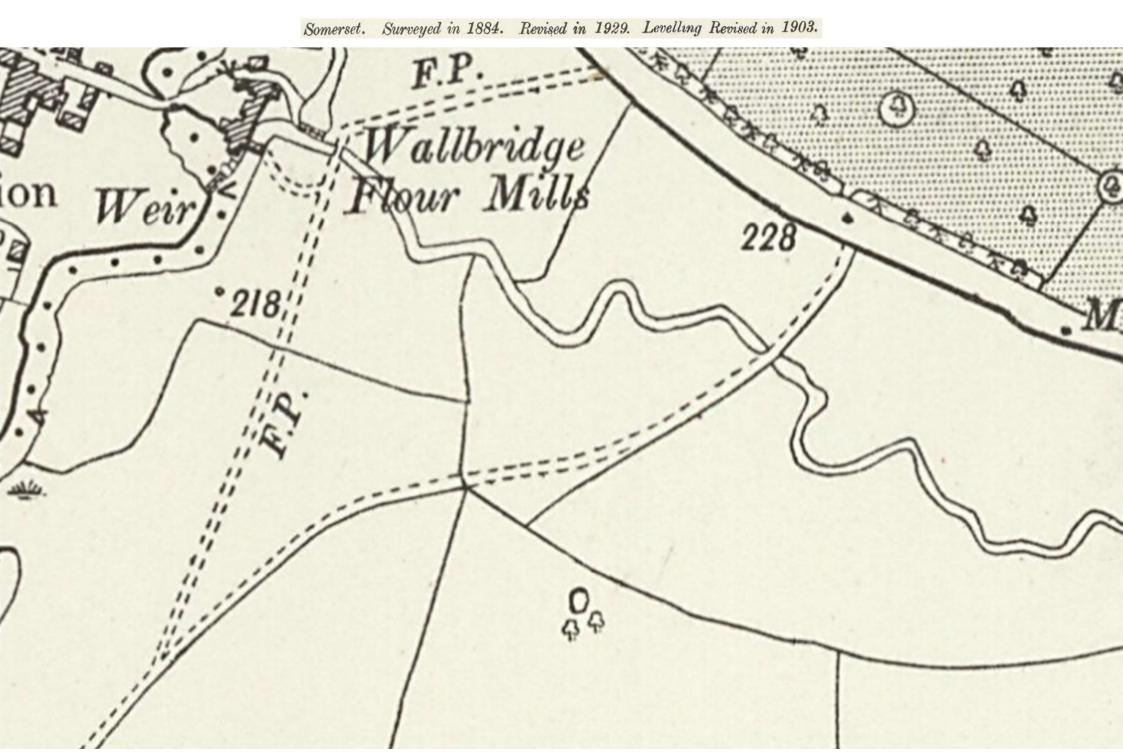


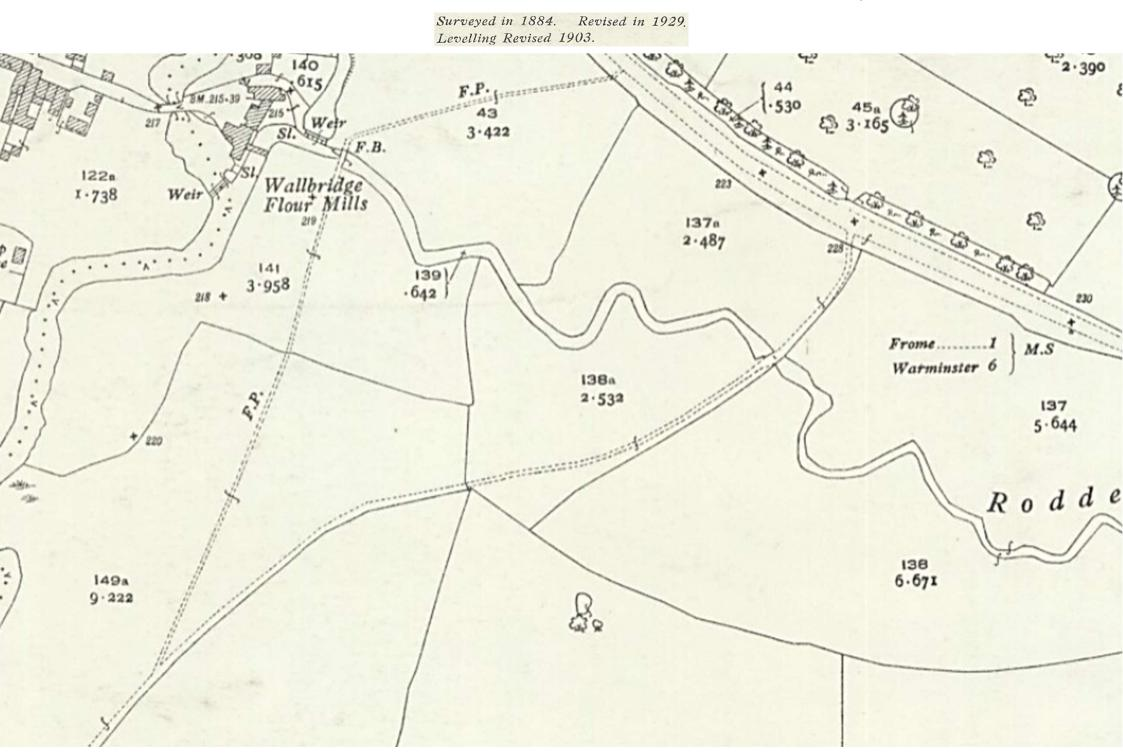


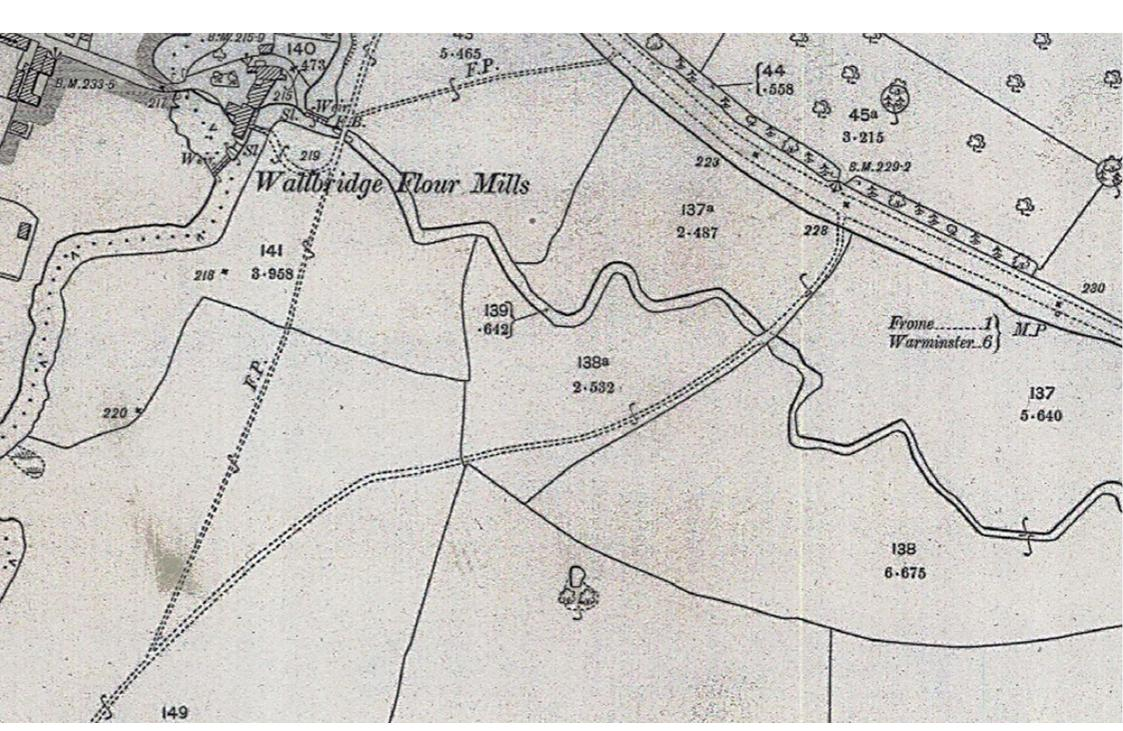


https://maps.nls.uk/view/101461333

OS Six-inch map Revised 1929 Published 1930



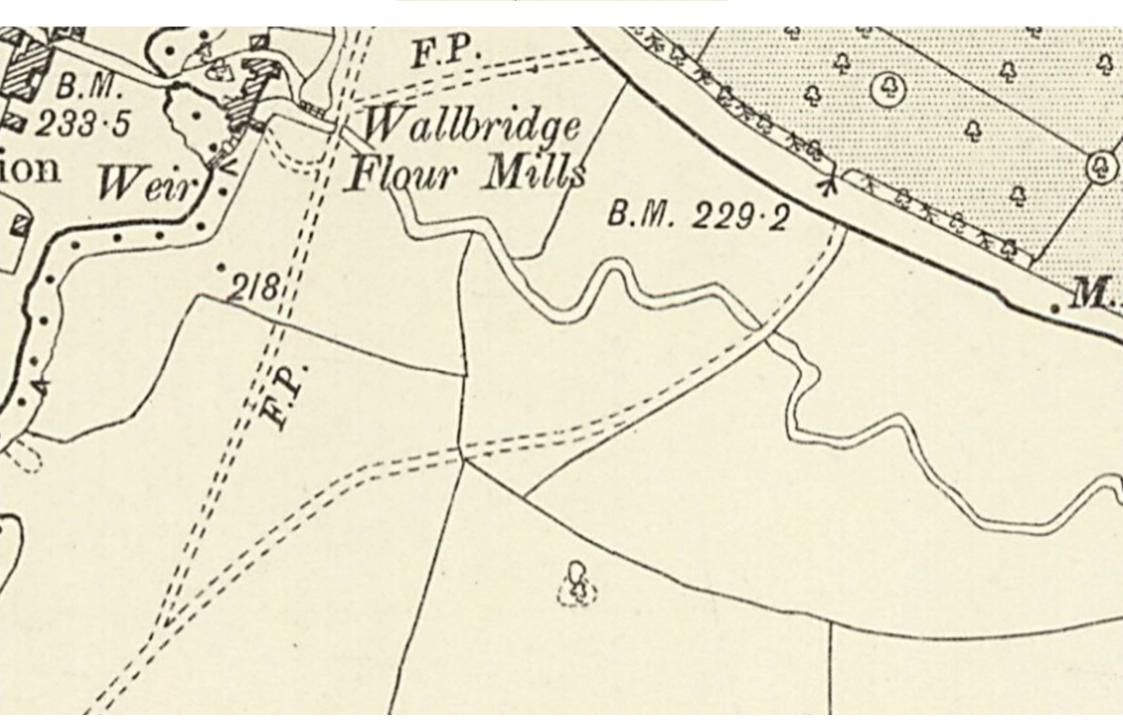




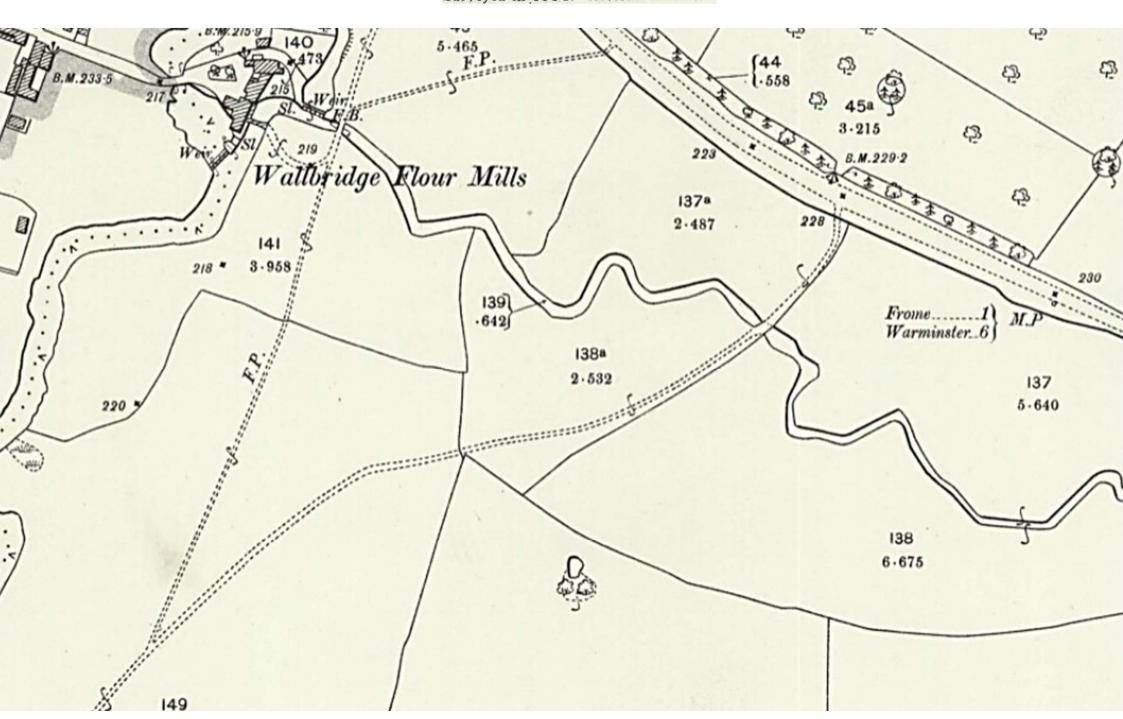
https://maps.nls.uk/view/101461336

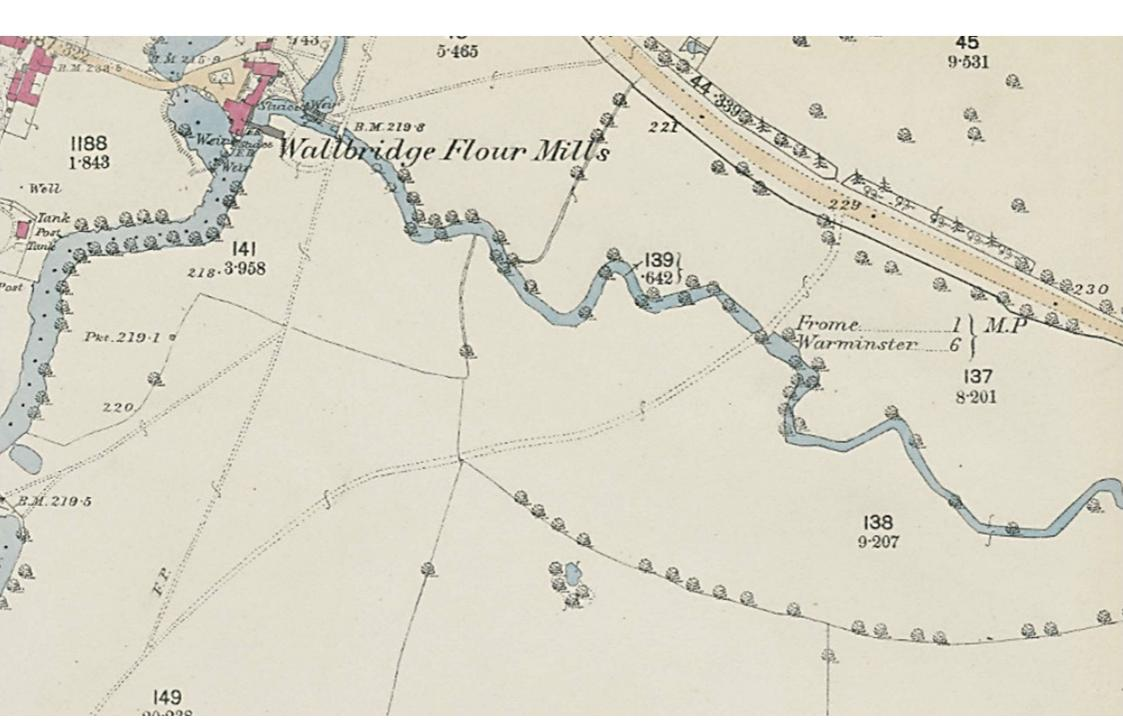
OS Six-inch map Revised 1902 Published 1904

Somerset. Surveyed in 1884. Revised in 1902.



Surveyed in 1884. Revised in 1902.



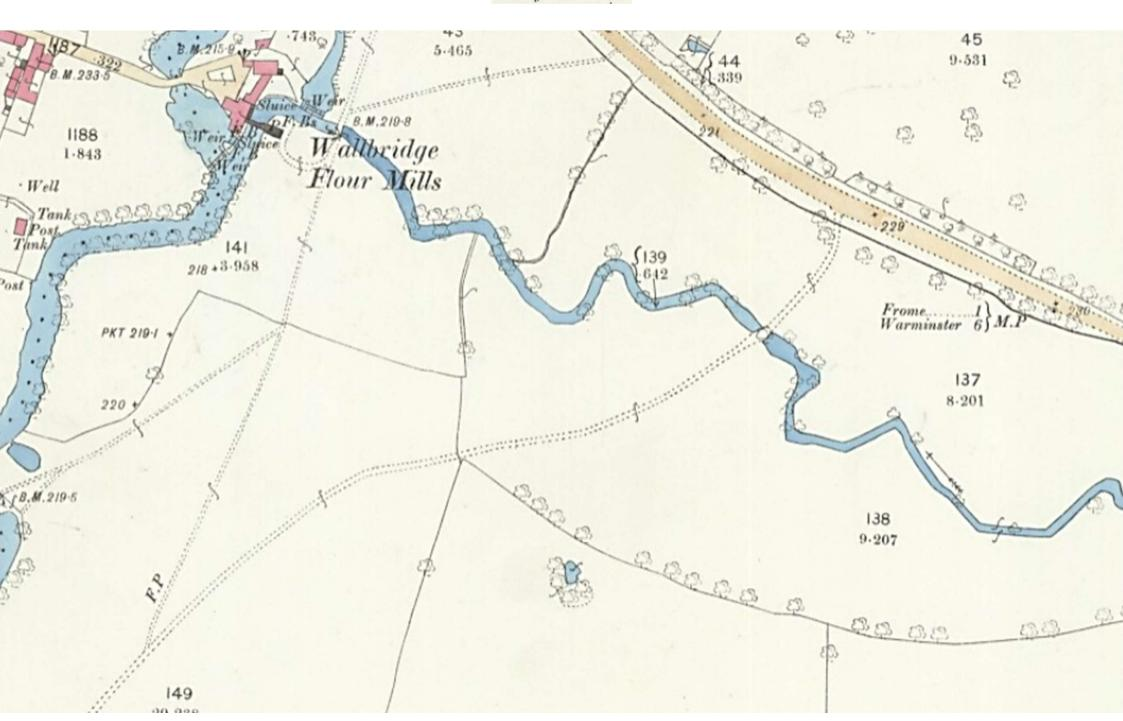


Insufficient coverage on the map on the website

Surveyed in 1885.



Surveyed in 1884



Insufficient coverage on the map on the website



Excludes Rodden Parish so nothing shown East of the river

From the map "Manors of Rodden, Flintford and Grinton 1776"

